題名 ISWI Newsletter - Vol. 2 No. 76 差出人 George Maeda

Dear ISWI Participant:

With pleasure I attach two documents from the 61st International Astronautical Congress, Prague. Both came to me via Dr Hans Haubold at UNOOSA in Vienna, Austria.

: CONTRIBUTIONS OF THE UNITED NATIONS OFFICE FOR OUTER SPACE : AFFAIRS TO THE INTERNATIONAL SPACE WEATHER INITIATIVE (ISWI)

(File: ISWI_7.pdf)

The Second Document-----

: IAA STUDY GROUP ON INTERNATIONAL COOPERATION ON SPACE WEATHER (File: IAA_sw.pdf)

As always, these will be archived at the "ISWI Newsletter Archive" maintained at the ISWI website.

Cordially yours, George Maeda The Editor 61st International Astronautical Congress, Prague, CZ. Copyright ©2010 by the International Astronautical Federation. All rights reserved.

IAC-10-E3.2.6

CONTRIBUTIONS OF THE UNITED NATIONS OFFICE FOR OUTER SPACE AFFAIRS TO THE INTERNATIONAL SPACE WEATHER INITIATIVE (ISWI)

H.J. Haubold United Nations Office for Outer Space Affairs, hans.haubold@unoosa.org

S. Gadimova United Nations Office for Outer Space Affairs, sharafat.gadimova@unoosa.org

W. Balogh United Nations Office for Outer Space Affairs, werner.balogh@unoosa.org

ABSTRACT

In 2010, the United Nations Committee on the Peaceful Uses of Outer Space began consideration of a new agenda item under a three-year work plan on the International Space Weather Initiative (ISWI). The main objectives of ISWI are to contribute to the development of the scientific insight necessary to improve understanding and forecasting capabilities of space weather as well as to education and public outreach. The United Nations Programme on Space Applications, implemented by the Office for Outer Space Affairs, is implementing ISWI in the framework of its United Nations Basic Space Science Initiative (UNBSSI), a long-term effort, launched in 1991, for the development of basic space science and for international and regional cooperation in this field on a worldwide basis, particularly in developing countries. UNBSSI encompassed a series of workshops, held from 1991 to 2004, which addressed the status of basic space science in Africa, Asia and the Pacific, Latin America and the Caribbean, and Western Asia. As a result several small astronomical research facilities have been inaugurated and education programmes at the university level were established. Between 2005 and 2009, the UNBSSI activities were dedicated to promoting activities related to the International Heliophysical Year 2007 (IHY), which contributed to the establishment of a series of worldwide ground-based instrument networks, a node of which is also operated by the Office for Outer Space Affairs. Building on these accomplishments, UNBSSI is now focussing on the ISWI.

I. THE INTERNATIONAL SPACE WEATHER INITIATIVE

Globally there is growing interest in better understanding solar-terrestrial interactions, particularly patterns and trends in space weather. This is not only for scientific reasons, but also because the reliable operation of ground- and space-based assets and infrastructures increasingly dependent on their robustness against the detrimental effects of space weather. The depictions contained in Figure 1 have been frequently used by the United Nations Office for Outer Space Affairs (UNOOSA) to illustrate the

impact of solar activity on planet Earth. Consequently, in February 2009, United Nations Member States represented in the United Nations Committee on the Peaceful Uses of Outer Space (UNCOPUOS) proposed the International Space Weather Initiative (ISWI) as a new agenda item to be taken up in the UNCOPUOS Scientific and Technical Subcommittee under a three-year workplan from 2010 to 2012 [1]:

 2010 Consider reports on regional and international plans. Encourage continued operation of existing instrument arrays and encourage new instrument deployments;

IAC-10-E3.2.6 Page 1 of 8



Fig. 1 The impact of solar activity on planet Earth (NASA)

- 2011 Consider reports on regional and international plans. Identify gaps and synergies in ongoing activities. Encourage continued
- operation of existing instrument arrays and encourage new instrument deployments;
- 2012 Finalize a report on regional and international plans. Encourage continued operation of existing instrument arrays and encourage new instrument deployments.

The agenda item was subsequently endorsed by the Committee in June 2009 and by the General Assembly in December 2009 [2], [3].

ISWI contributes to the observation of space weather phenomena through the deployment of ground-based instrument arrays (magnetometers, solar telescopes, VLF monitors, GPS receivers, particle detectors) and the sharing of recorded data among researchers around the world. It is implemented by UNOOSA in the framework of its United Nations Basic Space Science Initiative (UNBSSI). Member States are also called upon to raise awareness for international cooperation to address ISWI.

UNBSSI is a long-term effort by UNOOSA for the development of space science and regional and international cooperation in this field on a worldwide basis, particularly in the developing countries. Between 1991 and 2004 a series of basic space science workshops were held to address the status of space science in Asia and the Pacific, Latin America and the Caribbean, Africa, Western Asia and Europe. Based on the recommendation of these workshops, UNBSSI resulted in the inauguration of planetariums and small astronomical telescope facilities in developing countries as well as the development of educational materials for teaching and observing programmes and contributed to improving access to astrophysical data systems and the promotion of the virtual observatory concept for the development of astronomy on a worldwide basis [4], [5].

Following the proclamation of 2007 as the International Heliophysical Year (IHY), proposed by UNCOPUOS and supported by the General Assembly, UNBSSI activities focused on the promotion of activities related to the IHY [6], [7]. Between 2005 and 2009 a series of workshops on basic space science and the International Heliophysical Year 2007 were held [8]. IHY involved thousands of scientists from more than 70 United Nations Member States and included the deployment of a series of instrumentation arrays, including in the developing countries. This result was the outcome of the early recognition in the planning of the IHY that the understanding of solar-terrestrial interaction was limited due to the lack of observations in key geographical areas. The issue was addressed in the workshops and facilitated the collaboration between research scientists in scientifically interesting geographical locations and researchers in countries with the expertise to build the necessary observation instruments. Science teams emerged, grouped around a lead scientist who provided the instruments or fabrication plans for instruments in instrument array. The nation hosting instruments of an array provided support for the local scientists and the required research infrastructure. All data and data analysis activities are shared within each science team. The 14 instrument array deployed during the IHY included magnetometers to measure the Earth's magnetic

IAC-10-E3.2.6 Page 2 of 8

field, radio antennas to observer solar coronal mass ejections, GPS receivers, very low frequency radio receivers, all-sky cameras to observer the ionosphere and muon detectors to observer energetic particles [9]. Currently, more than 1,000 instruments are operational in these instrument arrays, which include the Scintillation Network Decision Aid (SCINDA), the Atmospheric Weather Electromagnetic System of Observation, Modeling and Education (AWESOME), the Sudden Ionospheric Disturbances (SID) monitor, the Remote Equatorial Nighttime Observatory for Ionospheric Regions (RENOIR), the Compound Astronomical Low-cost Low-frequency Instrument for Spectroscopy and Transportable Observatory (CALLISTO), the Magnetic Data Acquisition System (MAGDAS) and the African dual frequency GPS network (GPS-Africa).

ISWI is building on the accomplishments made as a result of the celebration of the IHY. The ISWI objectives can be summarized as follows: (a) continuing to deploy new instrumentation, (b) developing data analysis processes, (c) developing predictive models using International Space Weather Initiative data from the instrument arrays to improve scientific knowledge and to enable future space weather prediction services and (d) continuing to promote knowledge of heliophysics through education and public outreach [10]. The Initiative is open to scientists from all countries. They can join either as instrument hosts or as instrument providers. Information on the groundbased worldwide instrument arrays was being distributed through a newsletter being published by the Space Environment Research Centre of Kyushu University, Japan (to subscribe send a blank message to ISWInewsletter-on@mail-list.com) and through the website of the International Space Weather Initiative (www.iswi-secretariat.org).

II. ISWI IN THE UNITED NATIONS PERMANENT SPACE EXHIBIT

For many years UNOOSA has maintained the United Nations Permanent Space Exhibit located at the Vienna International Centre. The exhibit is one of the highlights of the public tours conducted by the United Nations Information Services (UNIS) at the United Nations Office at Vienna. Each year



Fig. 2 ISWI displays in the UNOOSA permanent space exhibit at the United Nations Office at Vienna

several ten-thousands of visitors get to see the exhibit when participating in these tours.

A corner of the exhibit is dedicated to ISWI and displays posters with information on the array of instrument networks deployed during IHY and ISWI. A continuously cycling slide show provides an easy to understand explanation of space weather and its influences on Earth. A model of the COR1 coronogaph instrument from the Solar TErrestrial RElations Observatory (STEREO) satellite mission, presented by NASA, is also displayed (see Fig.2). In addition the exhibit also hosts an operational instrument of one of the worldwide ISWI instrument arrays.

III. INSTRUMENT ARRAY OF SUDDEN IONOSPHERIC DISTURBANCES MONITORS

The Earth's ionosphere is located from approximately 70 km above the Earth's surface and is strongly interacting with the intense X-ray and ultraviolet radiation released by the Sun during solar events. Stanford University has developed the inexpensive Sudden Ionospheric Disturbance monitors (SID) and the more sophisticated Atmospheric Weather Electromagnetic System for Observation Modeling and Education monitors (AWESOME)* that can be used to monitor this interaction (see Fig. 3). Students in educational institutions can install and use these instruments at

IAC-10-E3.2.6 Page 3 of 8

^{*} see http://solar-center.stanford.edu/SID





Fig. 3 SID and AWSOME instruments (Stanford Solar Center)

their local high school or university and can thus become part of the worldwide SID or AWESOME instrument array (see Fig. 4).

With the installation of a SID monitor at the permanent space exhibit at the United Nations Office at Vienna in November 2009, Vienna has become one of the many sites worldwide, reporting occurrences of solar flares as part of the ISWI. The system is simple indeed; the receiver monitors how ionospheric reflections of very low frequency waves in the 15 to 50 kHz range are affected during high energy events such as solar flares. The signals are emitted at transmitter sites designed to communicate with submarines, their measured intensity at the receiver is a direct measure of the polarisation at different levels of the ionosphere. Once the prototype antenna had been placed and connected to the SID receiver provided by

Stanford University, UNOOSA started getting results immediately and began automatically transmitting the data from the monitor to Stanford for further analysis on a daily basis. It is indeed a practical and enjoyable contribution to the global cooperation of SID instruments. Since then, a better antenna location has been selected to improve signal quality, and the original SID instrument has been replaced by the next generation receiver, the superSID, enabling UNOOSA to simultaneously monitor stations from all over Europe as well as one station at the east coast of the United States. Multiple sources enable UNOOSA to eliminate noise signals specific to one location, and to verify real ionospheric disturbances through comparison among the data collected from all sites. Experiments with the superSID continue. Recently, excellent results have been obtained by tuning the antenna to a

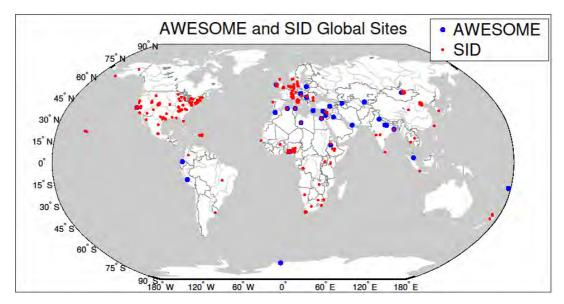


Fig. 4 World-wide locations of SID and AWESOME instruments

IAC-10-E3.2.6 Page 4 of 8

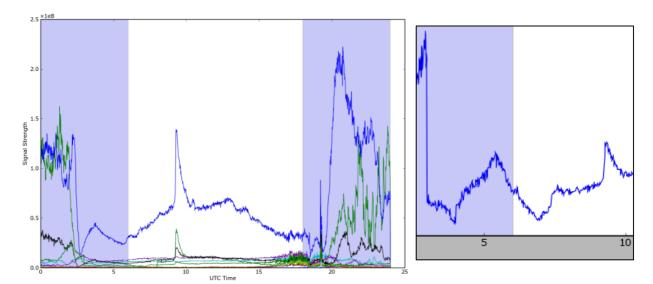


Fig. 5 Recording of a solar flare at 0900 UCT with magnitude C6 on 12 June 2010 with the SID monitor installed at the United Nations permanent space exhibit at the United Nations Office at Vienna. Graph on the right side depicts detail in the range around 0500 UCT.

specific transmitter to eliminate noise at nearby frequencies and by coupling the receiver to the antenna in the most optimal fashion to reduce the load on the antenna circuits.

The graph shown in Fig. 5 depicts the recording of a flare at 0900 UCT with magnitude C6 on 12 June 2010. Each line on the graph represents the signal amplitude from a specific transmitter. Measured signal strength is displayed over time. During day time the lowest D-layer of the ionosphere, through which the VLF signals have to penetrate to be reflected off the higher located Eand F-layers is weakening the signal. At night time the D-layer disappears and VLF signals are bounced off the E- and F-layers without having to penetrate through the D-layer. During day time in the presence of a Sudden Ionospheric Disturbance (SID) the ionisation of the D-layer is increased such that the VLF signals directly bounce of that layer, which results in the spikes appearing in the measured graph. Solar flares are classified into B-, C-, M-, and X-class flares. While B-class flares are too weak to be detected by SID, and X-class flares saturate the receiver, C- and M-class flares can be readily detected.

The data was confirmed by the Stanford Solar Centre and by another SID site in Germany we correspond with, and is also recorded in the data of the space weather instruments on the United States Geostationary Operational Environmental Satellite (GOES)[†]:

Event	Beg	Max	End	Obs	Q	Тур	Loc/f	Particulars	Reg
4370+	0902	0917	0922	G14	5	XRA	1-8A	C6.1 3.0E-03	1081

With a bit of imagination, one could also report a weaker flare noticeable on the NAA transmitter graph as depicted in the detail in Fig. 5.

The dip at around 0400 UCT corresponds to the GOES data as well, and being of smaller magnitude (C1) is plausible. Note that the changes in amplitude are not always positive; depending on constructive or destructive interference during the reflection in the ionosphere the signal is increased or decreased. While the sensitivity of the SID should be insufficient to pick up B-class flares, the sudden decrease at 0300 UCT could correspond to the following B3 event:

Event	Beg	Max	End	Obs	Q	Тур	Loc/f	Particulars	Reg
4340+	0253	0258	0303	G14	5	XRA	1-8A	B3.8 1.7E-04	1080

[†] see http://www.sec.noaa.gov/ftpmenu/indices/events.html

IAC-10-E3.2.6 Page 5 of 8

IV. UNITED NATIONS, ISWI AND ICG

International ISWI workshops have been tentatively scheduled to be hosted by Egypt (2010) for Western Asia, Nigeria (2011) for Africa, and Ecuador (2012) for Latin America and the Caribbean. The 2009 UN/ESA/NASA/JAXA Workshop on Basic Space Science and the International Heliophysical Year 2007, held in Daejeon, in the Republic of Korea in 2009, prepared detailed programmes for ISWI [8]. The first workshop on ISWI organized jointly by the United Nations, NASA and JAXA will be held in Luxor, Egypt, from 6 to 10 November 2010[§].

ISWI is also supported by the programme on GNSS applications implemented by the Office for Outer Space Affairs in its capacity as the Executive Secretariat of the International Committee on Global Navigation Satellite Systems (ICG)** [11]. ICG is contributing to and co-sponsoring several of the ISWI activities [12]. For example, the Office for Outer Space Affairs co-organized a workshop in Morocco to establish scientific and instrumental collaboration for observing the consequences of space weather. The workshop, held in Rabat from 18 to 24 November 2009, was hosted by the Mohammed V University at Souissi on behalf of the Government of Morocco. As a result of the workshop, two magnetometers (Magnetic Data Acquisition System (MAGDAS)), two GPS receivers (GPS-Africa and Scintillation Network Decision Aid (SCINDA)) and one radio spectrometer (Compound Astronomical Low-cost Low-frequency Instrument for Spectroscopy and Transportable Observatory (CALLISTO)) will be transferred to Moroccan observational sites.

Ionospheric modeling using Global Positioning System (GPS) data is the focus of extensive efforts within the GPS community (see Fig. 6). The range error caused by ionospheric delay in GPS signals is currently the largest component that affects the accuracy of positioning and navigation using single frequency determination GPS measurements. Ionospheric modeling is an effective approach for correcting the ionospheric range error and improving the GPS positioning



Fig. 6 A model of a GPS Block III satellite in the United Nations Permanent Space Exhibit

accuracy. The abundance of GPS measurements from worldwide-distributed GPS reference networks, which provide 24-h uninterrupted operational services to record dual-frequency GPS measurements, provides an ideal data source for ionospheric modeling research.

In the past decade, a large number of GPS reference networks have been deployed worldwide. Therefore, the GPS network facilities provide ionospheric model researchers an excellent data source, allowing the researchers to test, analyze and validate their ionospheric models with extensive GPS data sets. Many efforts of ionospheric model studies have been invested in developing innovative mathematical approaches, to produce better modeling performance and to generate near real-time ionospheric updates.

UNOOSA is planning to operate a GPS receiver for signals from different GNSS to supplement the qualitative results from the SID monitors. The receiver, once operational, would become part of the Scintillation Network Decision Aid (SCINDA)^{††} (United States) or GPS-Africa (France).

Furthermore the Basic Space Technology Initiative implemented in the framework of the United Nations Programme on Space Applications will consider the utility of nano- and microsatellites for the observation of space weather [13].

IAC-10-E3.2.6 Page 6 of 8

^{\$} see http://bssihy.kasi.re.kr/unbssw_newsletter.aspx

[§] see http://iswi.cu.edu.eg/

^{**} see http://www.icgsecretariat.org

^{†††} see http://www.fas.org/spp/military/program/nssrm/ initiatives/scinda.htm

The United Nations/Austria/ESA Symposium on "Small Satellite Programmes for Sustainable Development: Payloads for Small Satellite Programmes", to be held in Graz, Austria, from 21 to 24 September 2010 will include discussions and presentations on this topic^{‡‡}.

V. CONCLUSIONS

The United Nations Office for Outer Space Affairs, through the United Nations Programme on Space Applications and in its function as the Executive Secretariat of the International Committee on Global Navigation Satellite Systems will continue to contribute to the implementation of the International Space Weather Initiative.

The Sudden Ionospheric Disturbance (SID) monitor, successfully operating at the United Nations Office at Vienna and will shortly be extended to an Atmospheric Weather Electromagnetic System for Observation Modeling and Education (AWESOME) instrument that provides both solar and night-time research-quality data.

The Office will continue to report its ISWIrelated activities to the United Nations Committee on the Peaceful Uses of Outer Space at its forthcoming sessions in 2011.

REFERENCES

- [1] United Nations, "Report of the Scientific and Technical Subcommittee on its forty-sixth session, held in Vienna from 9 to 20 February 2009", A/AC.105/933, 6 March 2009
- [2] United Nations, "Report of the Committee on the Peaceful Uses of Outer Space", General Assembly Official Records, Sixty-fourth Session, Supplement No. 20, United Nations, New York, A/64/20, 2009
- [3] General Assembly Resolution 64/86, "International cooperation in the peaceful uses of outer space", 10 December 2009

‡‡ see http://www.unoosa.org/oosa/en/SAP/bsti/index.html and http://www.unoosa.org/oosa/en/SAP/act2010/graz/index.html

- [4] Haubold, H. and Balogh, W., "The United Nations Basic Space Science Initiative (UNBSSI)", Advances in Space Research 43, Elsevier, pp. 1854-1862, 15 June 2009
- [5] Haubold, H. and Gadimova, S, "Progress in basic space science education and research: The UNBSSI", Space Policy 26, Elsevier pp. 61-63, 2010
- [6] United Nations, "Report of the Committee on the Peaceful Uses of Outer Space", General Assembly Official Records, Sixty-fourth Session, Supplement No. 20, United Nations, New York, A/59/20, para. 135, 2004
- [7] General Assembly Resolution 59/116, "International cooperation in the peaceful uses of outer space", 10 December 2004
- [8] United Nations Committee on the Peaceful Uses of Outer Space, "Report on the Fifth United Nations/European Space Agency/National Aeronautics and Space Administration/Japan Aerospace Exploration Agency Workshop on Basic Space Science and the International Heliophyiscal Year 2007 (Daejeon, Republic of Korea, 21-25 September 2009)", A/AC.105/964, 19 November 2009
- [9] United Nations Office for Outer Space Affairs, "Putting the "I" in the IHY - Comprehensive overview on the worldwide organization of the International Heliophysical Year 2007", http://www.unoosa.org/pdf/publications/ihybookle tE.pdf
- [10] United Nations Committee on the Peaceful Uses of Outer Space, "Reports on national and regional activities related to the International Space Weather Initiative", A/AC.105/967, 3 December 2009
- [11] Gadimova, S. and Haubold, H.J., "The International Committee on Global Navigation Satellite Systems", ICES Yearbook & Directory of Members 2010, pp. 49-56
- [12] United Nations Committee on the Peaceful Uses of Outer Space, "Activities carried out in 2009 in the framework of the workplan of the International Committee on Global Navigation Satellite Systems", A/AC.105/950, 11 December 2009

IAC-10-E3.2.6 Page 7 of 8

[13] Balogh, W. and Haubold, H., Proposal for a United Nations Basic Space Technology Initiative, Advances in Space Research 43, Elsevier, pp. 1847-1853, 15 June 2009

The authors would like to acknowledge the contributions of Mr. Romain Kieffer, Chief of the General Support Section at the United Nations Office at Vienna (UNOV) and his staff for setting-up and maintaining the SID monitor at UNOV.

Note: United Nations documents quoted in this paper are available from the website of the Office for Outer Space Affairs at www.unoosa.org and from the Official Document System of the United Nations at documents.un.org.

Disclaimer: The views expressed in this paper are purely those of the author and do not necessarily reflect the position of the United Nations and its Office for Outer Space Affairs.

IAC-10-E3.2.6 Page 8 of 8

IAC-10-E3.2.1

IAA STUDY GROUP ON INTERNATIONAL COOPERATION ON SPACE WEATHER

L. Paxton

The John Hopkins University Applied Physics Laboratory, Laurel, MD, United States, larry.paxton@jhuapl.edu

W. Balogh

United Nations Office for Outer Space Affairs, werner.balogh@unoosa.org

D. Baker

University of Colorado, Boulder, United States, daniel.baker@lasp.colorado.edu

ABSTRACT

The complex interaction of the Solar magnetic field, electromagnetic radiation and particles emitted by the Sun and of galactic radiation with the interplanetary magnetic field and planetary atmospheres causes events and effects that are commonly referred to as space weather. Space weather can adversely affect spacecraft, satellites, electronic components and power-plant facilities, radio communications and other infrastructure elements on which human society is increasingly dependent. Over the last few decades a wide range of scientific programmes and international initiatives have been conducted to study space weather. They have contributed to increase our understanding of space weather-related events and effects. In 2010 the Scientific Activities Committee of the International Academy of Astronautics (IAA) approved the creation of a new Study Group on International Cooperation on Space Weather. The purpose of this Study Group is to review from an international, scientific, economic and policy perspective our present knowledge of space weather and its (socioeconomic) effects on human society, past and ongoing programmes and initiatives, identify possible existing gaps and untapped opportunities, and make recommendations and propose ways forward that could contribute to increase human society's understanding of - and resilience to - space weather. The paper will report on progress achieved in the work of the Study Group.

I. THE INTERNATIONAL SPACE WEATHER INITIATIVE

The growing interest in better understanding solar-terrestrial interactions, particularly patterns and trends in space weather is not only driven by scientific reasons, but increasingly also out of concern for the reliable operation of ground- and space-based assets and infrastructures vulnerable to the detrimental effects of space weather and for its societal and economic impact (see Fig. 1) [1]. International cooperation will be essential in setting up operational space weather monitoring capabilities. The United Nations Committee on the Peaceful Uses of Outer Space is the only body of

the United Nations that is exclusively concerned with international cooperation in the peaceful uses of outer space. Consequently, in February 2009, United Nations Member States represented UNCOPUOS proposed the International Space Weather Initiative (ISWI) as a new agenda item to be taken up in the UNCOPUOS Scientific and Technical Subcommittee under a three-year workplan from 2010 to 2012. The workplan states the following goals [2]:

 2010 Consider reports on regional and international plans. Encourage continued operation of existing instrument arrays and encourage new instrument deployments;

IAC-10-E3.2.1 Page 1 of 5



Fig. 1 The impact of solar activity on planet Earth (NASA)

- 2011 Consider reports on regional and international plans. Identify gaps and synergies in ongoing activities. Encourage continued operation of existing instrument arrays and encourage new instrument deployments;
- 2012 Finalize a report on regional and international plans. Encourage continued operation of existing instrument arrays and encourage new instrument deployments.

The ISWI agenda item was subsequently endorsed by the Committee in June 2009 and by the General Assembly in December 2009 [3], [4]. At the level of the United Nations Secretariat, the Initiative is implemented by the United Nations Office for Outer Space Affairs (UNOOSA) in the framework of its United Nations Basic Space Science Initiative (UNBSSI)*. Member States themselves are also called upon to raise awareness for international cooperation in space weather under ISWI. The Initiative is open to scientists from all countries.

UNBSSI is a long-term effort by UNOOSA for the development of space science and regional and international cooperation in this field on a worldwide basis, particularly in the developing countries. The original focus of the Initiative was geared towards capacity building in the basic space sciences, in fields such as astrophysics and observational astronomy [5], [6]. Following the proclamation of International Heliophysical Year (IHY) 2007 by the General Assembly of the United Nations, UNBSSI activities shifted to the promotion of activities related to the IHY [7], [8], [9]. IHY involved thousands of scientists from more than 70 United Nations Member States and included the deployment of a series of 14 instrumentation arrays, including in the developing countries. This result was the outcome of the early recognition in the planning of the IHY that the understanding of solar-terrestrial interaction was limited due to the lack of observations in key geographical areas [10].

ISWI is building on these accomplishments and is pursuing the following objectives: (a) continuing to deploy new instrumentation, (b) developing data analysis processes, (c) developing predictive models using International Space Weather Initiative data from the instrument arrays to improve scientific knowledge and to enable future space weather prediction services and (d) continuing to promote knowledge of heliophysics through education and public outreach [11].

As can be inferred from these objectives, ISWI will mainly be focused on ground-based observation networks. Many of the instruments in these networks are also operating in developing countries and therefore provide opportunities for scientists in these countries to make essential contributions to ISWI.

II. THE IAA STUDY GROUP ON INTERNATIONAL COOPERATION IN SPACE WEATHER

The International Academy of Astronautics (IAA) was founded in Stockholm on August 16, 1960 to foster the development of astronautics for peaceful purposes[†].IAA has members in more than 65 countries and is cooperating with national science or engineering academies. The work of the

IAC-10-E3.2.1 Page 2 of 5

-

^{*} See http://www.iswi-secretariat.org/

[†] See http://iaaweb.org/

Academy is structured around six Commissions: I. Space Physical Sciences, II. Space Life Sciences, III. Space Technology & System Development, IV. Space System Operation & Utilisation, V. Space Policy Law & Economy, and VI. Space & Society, Culture & Education. Over the years these Commissions have completed a series of influential studies conducted by Study Groups ("cosmic studies").

At the meeting of Commission V held during 60th International Astronautical Congress (IAC) in Daejeon, Republic of Korea, on 11 October 2009, a cosmic study on International Cooperation on Space Weather was proposed as a joint study between Commission V and Commission I and in coordination with Commission IV.

Following the IAC a proposal for forming an IAA Study Group on this topic was prepared. The Study Group (S 5.9) was subsequently formally approved by IAA's Scientific Activities Committee (SAC) in March 2010[‡].

Goals of the Study Group

The overall goals of the Study Group are to:

- 1. Prepare a comprehensive, transdisciplinary review/overview - in an international context - of the present status of understanding of space weather-related events and their effect on human activities for different societies and for different economic sectors.
- 2. Prepare a comprehensive, transdisciplinary review/overview of world-wide planned and ongoing space weather-related activities (space-based and ground-based observations, modeling and forecast development).
- 3. Review international cooperation activities and advice on the role of international cooperation in addressing space weather-related issues, such as possible cooperation towards global space-weather monitoring capabilities.

[‡] See http://iaaweb.org/content/view/378/529/

- 4. Identify opportunities for international cooperation in the standaridization, sharing and assimilation of timely/operational data.
- 5. Identify opportunities for international cooperation to create optimized models to produce accurate (modeling/simulations/prediction), timely forecasts, tailored to needs in each country or region of the world.
- 6. Review existing and planned space-based missions and ground-based networks to identify gaps and opportunities not yet covered.
- 7. Provide policy makers with a range of options dealing with space weather effects.
- 8. Provide balanced and responsible information to the public, press and governments, particularly also in developing countries, about space weather causes and consequences.

The Study Group also aims to address the following three intermediate goals:

- 1. Support discussions under the agenda item "International Space Weather Initiative" in the Scientific and Technical Subcommittee of the United Nations Committee on the Peaceful Uses of Outer Space (UNCOPUOS) (2010-2012).
- 2. Support discussion, if relevant, under the agenda item "Long-term sustainability of outer space activities" in the Scientific and Technical Subcommittee of UNCOPUOS (2010-2012/2013).
- 3. Support discussions of the Interprogramme Coordination Team on Space Weather of the WMO.

The Study Group will not duplicate work that is already ongoing in the framework of ISWI, but will consider how low impact data products from the ISWI ground-based instrument arrays may contribute to the wider framework of space weather operation (see Fig.2). The Study Group will also address other relevant space weather-related issues.

IAC-10-E3.2.1 Page 3 of 5

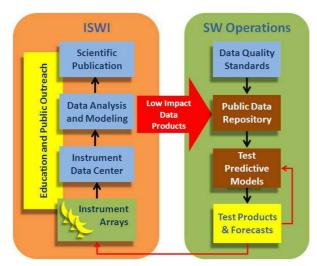


Fig. 2 ISWI and Space Weather Operations. The Study Group will consider how low impact data products from the ISWI ground-based instrument arrays may contribute to the wider framework of space weather operation (Graphics courtesy of Dr. Joseph Davila, NASA)

Target Community and Expected Effects

The study targets the international space community as well as all other communities that are potentially affected by space weather-related phenomena.

It is anticipated that the study team will provide valuable input to the discussions in the framework of the 3-year workplan of the International Space Weather Initiative in the Scientific and Technical 2010-2012.

In addition the discussions under the new agenda item on "Long-term sustainability of outer space activities" in the Scientific and Technical Subcommittee of UNCOPUOS in the years from 2010-2012/2013 may benefit from the study results.

The outcome of the study may also be relevant to the work of other international bodies, such as the International Telecommunications Union (ITU) and the World Meteorological Organization (WMO).

III. RESULTS OF THE FIRST MEETING OF THE STUDY GROUP

The 1st Meeting of the IAA Study Group on International Cooperation on Space Weather was held on 15 February 2010, on the margins of the 47th Session of the Scientific and Technical Subcommittee of the United Nations Committee on the Peaceful Uses of Outer Space.

The Meeting was attended by 16 Study Group Members. Participation in the Study Group is open to all those with an interest/stake in space weather-related issues. Study Group members participate and act in their personal capacity.

Participants at the meeting refined the overall and intermediate goals of the Study Group as reflected in this paper. An initial outline of the Study Group Report was prepared.

IV. CONCLUSIONS

The study shall provide a comprehensive picture of how space weather effects on human activities and the role of international cooperation in understanding and minimizing potential threats posed by space weather.

It is also expected that the study will contribute to informed decision making and to the promotion of international cooperation.

The next meetings of the Study Group are planned to be held during the 61st International Astronautical Congress (IAC) in Prague, Czech Republic, taking place from 27 September to 1 October 2010 in connection with IAA Symposium/Session E3.2 on "Policy and economic aspects of space weather" and during the forthcoming 48th session of the UNCOPUOS Scientific and Technical Subcommittee, taking place from 7-16 February 2011 in Vienna, Austria.

REFERENCES

[1] Space Studies Board, National Research Council, "Severe Space Weather Impacts – Understanding Societal and Economic Impacts", The National Academies Press, Washington DC, 2008

IAC-10-E3.2.1 Page 4 of 5

- [2] United Nations, "Report of the Scientific and Technical Subcommittee on its forty-sixth session, held in Vienna from 9 to 20 February 2009", A/AC.105/933, 6 March 2009
- [3] United Nations, "Report of the Committee on the Peaceful Uses of Outer Space", General Assembly Official Records, Sixty-fourth Session, Supplement No. 20, United Nations, New York, A/64/20, 2009
- [4] General Assembly Resolution 64/86, "International cooperation in the peaceful uses of outer space", 10 December 2009
- [5] Haubold, H. and Balogh, W., "The United Nations Basic Space Science Initiative (UNBSSI)", Advances in Space Research 43, Elsevier, pp. 1854-1862, 15 June 2009
- [6] Haubold, H. and Gadimova, S, "Progress in basic space science education and research: The UNBSSI", Space Policy 26, Elsevier pp. 61-63, 2010
- [7] United Nations, "Report of the Committee on the Peaceful Uses of Outer Space", General Assembly Official Records, Sixty-fourth Session, Supplement No. 20, United Nations, New York, A/59/20, para. 135, 2004
- [8] General Assembly Resolution 59/116, "International cooperation in the peaceful uses of outer space", 10 December 2004
- [9] United Nations Committee on the Peaceful Uses of Outer Space, "Report on the Fifth United Nations/European Space Agency/National Aeronautics and Space Administration/Japan Aerospace Exploration Agency Workshop on Basic Space Science and the International Heliophyiscal Year 2007 (Daejeon, Republic of Korea, 21-25 September 2009)", A/AC.105/964, 19 November 2009
- [10] United Nations Office for Outer Space Affairs, "Putting the "I" in the IHY - Comprehensive overview on the worldwide organization of the International Heliophysical Year 2007", http://www.unoosa.org/pdf/publications/ihybookle tE.pdf

[11] United Nations Committee on the Peaceful Uses of Outer Space, "Reports on national and regional activities related to the International Space Weather Initiative", A/AC.105/967, 3 December 2009

Note: United Nations documents quoted in this paper are available from the website of the Office for Outer Space Affairs at www.unoosa.org and from the Official Document System of the United Nations at documents.un.org.

Disclaimer: The views expressed in this paper are purely those of the author and do not necessarily reflect the position of the United Nations and its Office for Outer Space Affairs.

IAC-10-E3.2.1 Page 5 of 5