



COMPET – Space Weather 2017 Grant Agreement 776011

Overview of the TechTIDE project: Warning and Mitigation Technologies for Travelling Ionospheric Identification Effects

Anna Belehaki, National Observatory of Athens

and TechTIDE Consortium (www.tech-tide.eu)



Why do we care about TIDs



TIDs affect all services that rely on predictable ionospheric radio wave propagation.

- HF Geolocation
- HF Communication
- GNSS, Satellite communication, SBAS
- Explosion monitoring
- Large scale TIDs propagate with wavelengths of 1000 3000 km, velocity of 300 1000 m/s and amplitude grater than 5-10 TECU. LSTIDs are associated with auroral and geomagnetic activity
- Medium scale TIDs propagate with wavelength of 100-300 km, velocity of 100m/s and amplitude of 1 TEC, occasionally 10 TECU. MSTIDs are mostly associated with ionospheric coupling from below, no clear correlation with geomagnetic activity.

Funded by EC H2020 COMPET Space Weather Call 2017

TechTIDE

TechTIDE consortium

- National Observatory of Athens (NOA), Greece
- Deutsches Zentrum f
 ür Luft- und Raumfahrt (DLR), Germany
- Ustav Fyziky Atmosfery AV CR (IAP), Czech Republic

The overarching objective of TechTIDE is to design and test new viable TID impact mitigation strategies for the technologies affected by the TIDs and in close collaboration with operators of these technologies, to demonstrate the added value of the proposed mitigation techniques which are based on TechTIDE products.



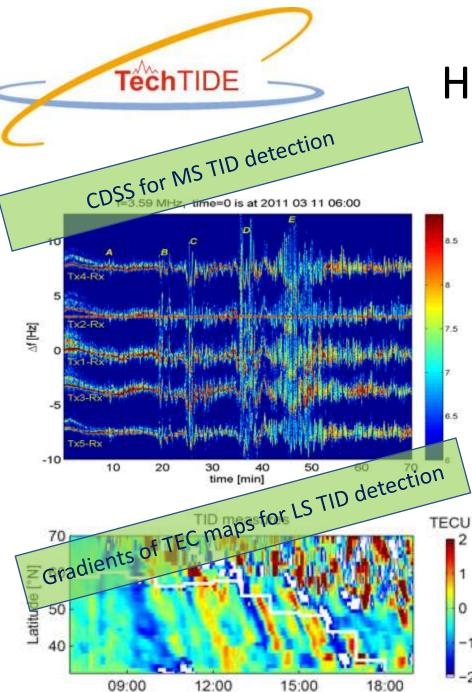
Frederick University (FU), Cyprus

German Federal Police (GFP), Germany



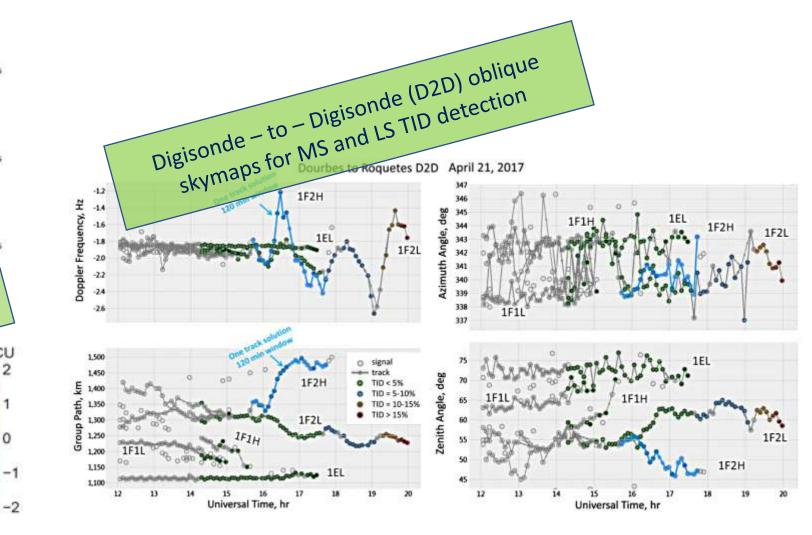
5 m

, France



How to detect TIDs?







Considerations



- Each method has advantages and constraints considering the users' requirements:
 - Timeliness: Real-time detection
 - Geographic coverage: local, regional
 - Prediction capability: nowcasting and forecasting
 - Amplitude of perturbation: MS and LS
 - Observed parameter that is perturbed due to TIDs: TEC, Ne(h), HF signal deviation in respect to expected conditions (angles of arrival, Doppler shift)
- There is no method to satisfy all the criteria.
- A combined analysis of results from various methodologies is used to extract a comprehensive information required by the users

TID methodologies for direct identification – D2D



HF-TID method (Reinisch et al., 2018; Huang et al., 2016; Belehaki et al., 2015)

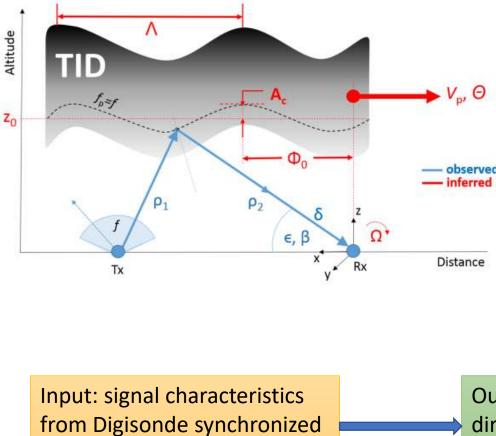
operation.

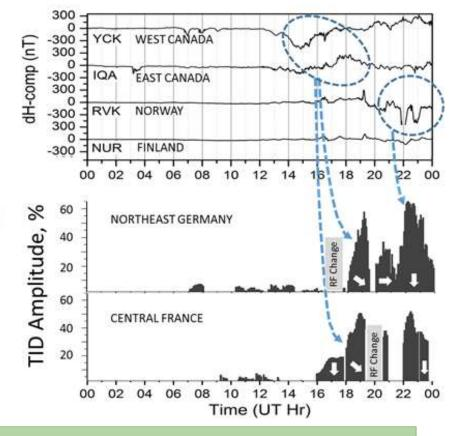
Altitude

The method is based on the real-time analysis of remotesensing data from synchronized, network coordinated HF soundings between pairs of DPS4Ds

TechTIDE

The method detects perturbations in space from all possible sources (solar and lower atmosphere origin) and it is suitable for the identification of **both MS** and LS TIDs.





Output: TID velocity, amplitude, propagation direction at the signal reflection point between the stations

TID methodologies for direct identification - CDSS



CDSS-MSTID detection method (Lastovicka and Chum, 2017)

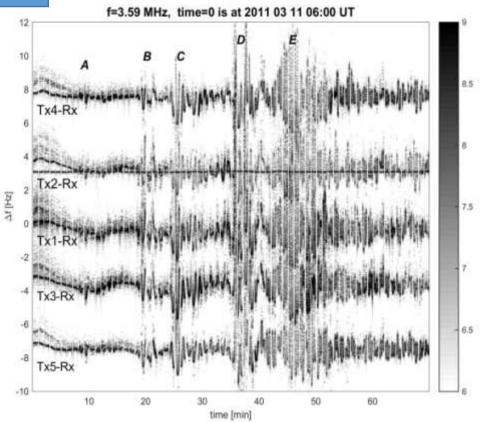
CDSS method identifies perturbations in space mainly caused by MSTIDs; while it is less sensitive in LSTIDs. The method has been tested with historical data from the networks operated in Europe and S. Africa.

Input: CDSS reflected signals and critical ionospheric characteristics and irregularities (such as spread-F conditions).

TechTIDE

Output: Doppler shifts and evaluation of the signal to noise ratio to provide a confidence level.

In TechTIDE the CDSS method will be implemented in real-time operation and we expect to have a near-real time system to provide warnings for MSTID activity.

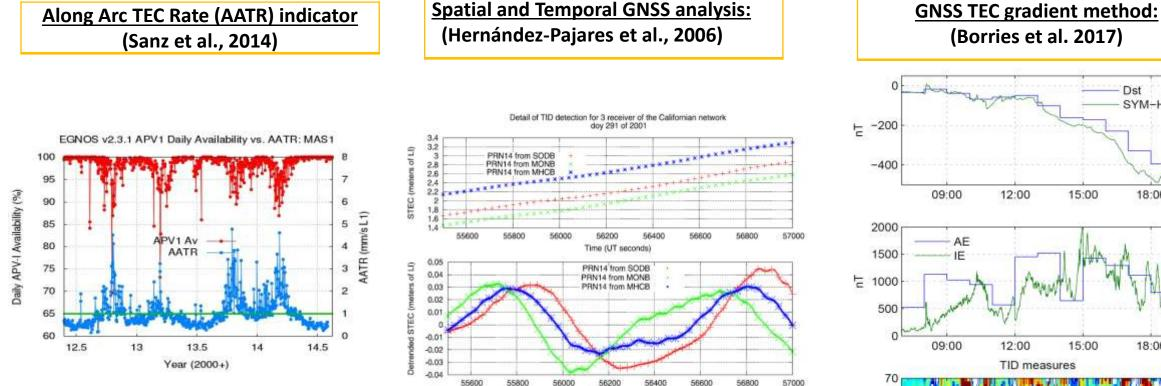


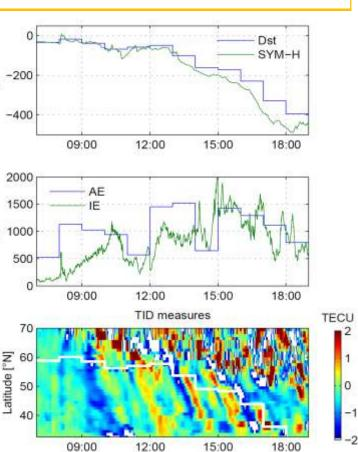


TID verification methodologies: based on GNSS TEC

Time (UT seconds)





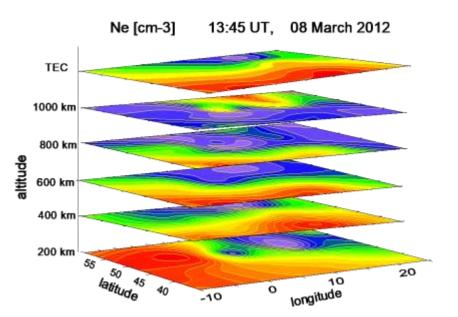


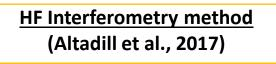
TID verification methodologies: based on DPS VI data

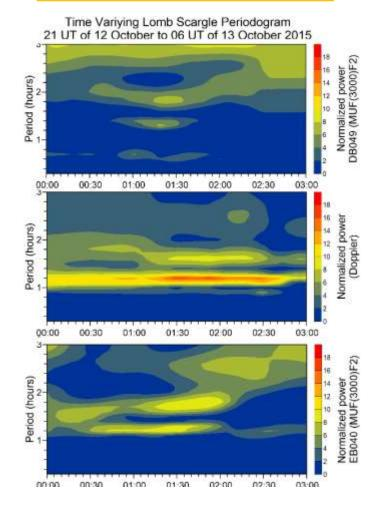


TaD 3D mapping of the electron density: (Kutiev, et al, 2016)

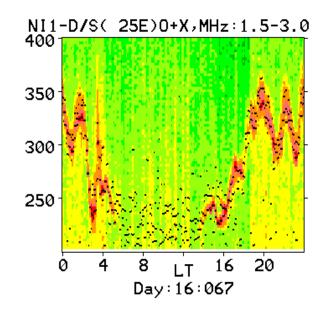
TechTIDE







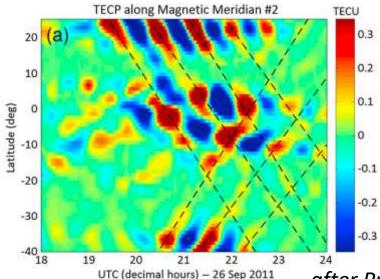
<u>Height-Time reflection Intensity (HTI</u> <u>method:</u> Spectral analysis can infer the periodicity of the dominant wave activity over each station. (Haldoupis, Haralambous et al., 2006)



The basic network of TechTIDE monitoring stations

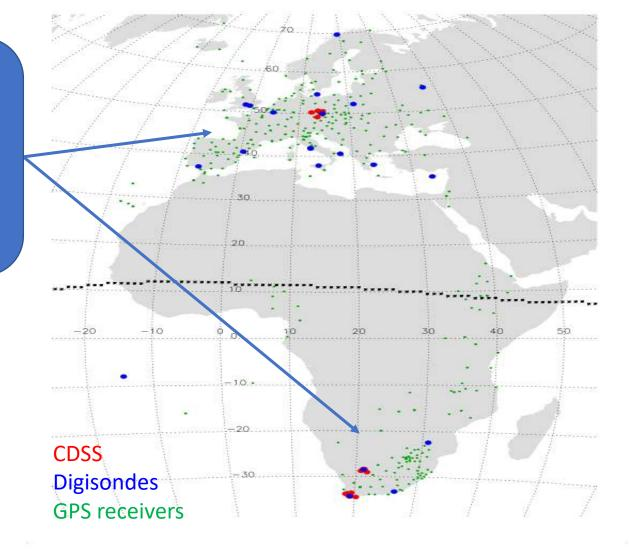


Similar monitoring facilities operate in Europe and South African regions, allowing detection of TIDs simultaneously in the two hemispheres



TechTIDE

after Pradipta et al., 2016







TechTIDE key milestones

January 2019: TID identification codes, open access, in TechTIDE repository -> <u>www.tech-tide.eu</u>
 April 2019: Release of the first TechTIDE system
 May 2019: Organization of the 1st TechTIDE users' workshop
 October 2019: Release of the second TechTIDE system + 2nd TechTIDE users' workshop
 April 2020: Release of the final TechTIDE system + 3rd TechTIDE users' workshop



WEB: http://tech-tide.eu Twitter: @ Tech_TIDE