******************************* * ISWI Newsletter - Vol. 5 No. 009 18 January 2013 * I S W I = International Space Weather Initiative (www.iswi-secretariat.org) * Publisher: Professor K. Yumoto, ICSWSE, Kyushu University, Japan * Editor-in-Chief: Mr. George Maeda, ICSWSE (maeda[at]serc.kyushu-u.ac.jp)* Archive location: www.iswi-secretariat.org (maintained by Bulgaria) [click on "Publication" tab, then on "Newsletter Archive"] Caveat: Under the Ground Rules of ISWI, if you use any material from the ISWI Newsletter or Website, however minor it may seem to you, you must give proper credit to the original source. ************************************ Attachment(s): (1) "status_38_20130116_V0", 1 MB pdf, 15 pages.

: Re

: Callisto Status Report #38

Dear ISWI Participant:

I am pleased to attach for your perusal the latest Status Report from the CALLISTO Project of ISWI.

(As always, the report is from Christian Monstein, Institute for Astronomy, Zurich, Switzerland.)

It is very interesting! Christian comments on it as follows:

"Attached is the latest status report presenting a compilation of a Type II burst from January 13th of this year. It was observed with at least 15 instruments at different locations worldwide. This event is a nice example to study instrumental effects as well as to derive the shock speed of the CME. Given the large variety of quality of different observatories it might also help to optimize instrumental setups (frequency range, frequency resolution, time resolution, pointing system, antenna, channel bandwidth, integration time etc.) "

-----> Thank you Christian for this fascinating status report.

Reminder to all: He still has CALLISTO instruments available for sale. Also, he can travel to your institute to facilitate any CALLISTO installation if you can shoulder his travel expenses (see ISWI Newsletter, Volume 5, Number 002, for the initial explanation of his attractive offer).

Keeping the ISWI Faith with your unwavering support,

- : George Maeda
- : The Editor
- : ISWI Newsletter





e-Callisto status report #38

1st time when 15 different instruments observed a type II burst at the same time:

NOAA:									
3130	0835	0838	0840	G15	5	XRA	1-8A	M1.7	2.0E-03
3130	0836	////	0837	SVI	C	RSP	025-180	III/2	
3130	0839	////	0840	SVI	C	RSP	102-180	II/1	1179

Type II burst shows in most observations fundamental emission, harmonic emission with split band and herring bones structures.

Plots are presented in alphabetical order from Almaty to SWMC:

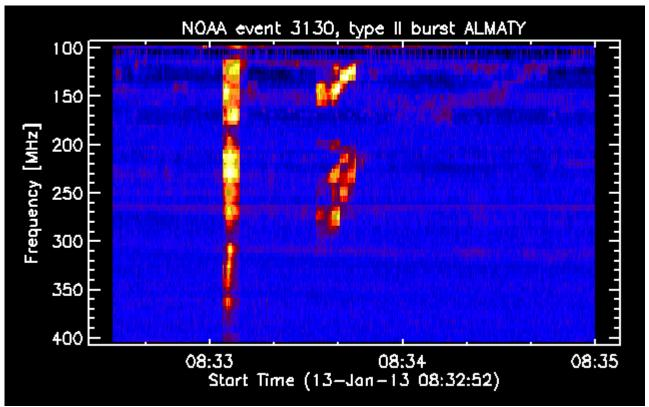


Figure 1: ALMATY, Kazakhstan. Antenna = LPDA pointing to the sun. Remark: X-axis timing-error. Frequency resolution: 4.1 MHz



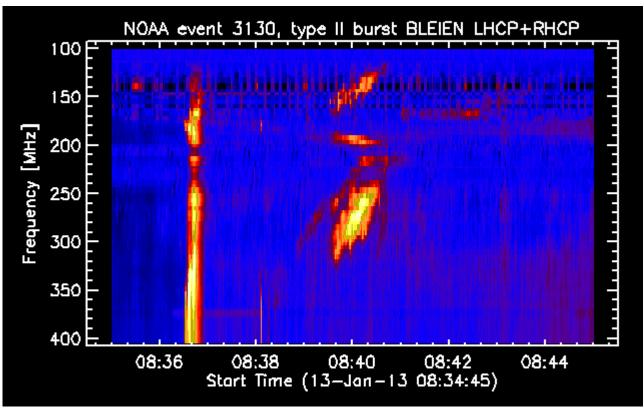
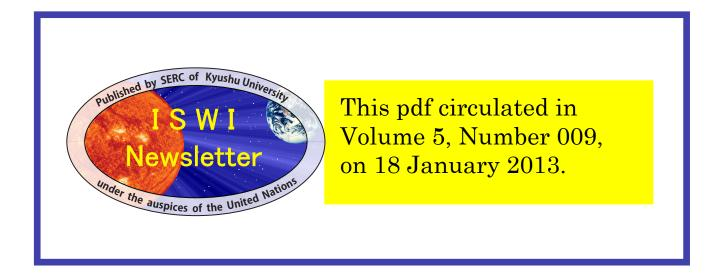


Figure 2: Bleien, Switzerland 7m dish pointing to the sun. I = LHCP + RHCP Frequency resolution: 4.1 MHz



Page: 2/15



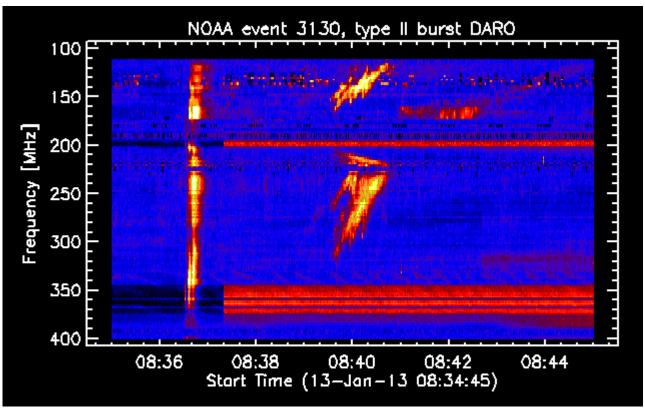
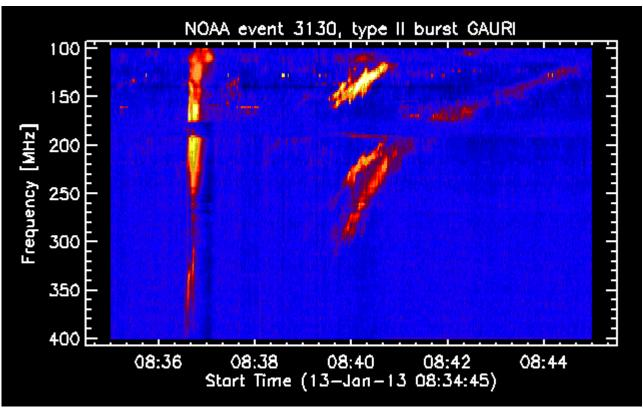


Figure 3: DARO Dingden Amateur Radio Observatory, Germany. Antenna LPDA pointing to the sun. Frequency resolution: 1.8 MHz

Page: 3/15





Page: 4/15

Figure 4: Gauribidanur, India. LPDA pointing to zenith.

Frequency resolution: 1.8 MHz



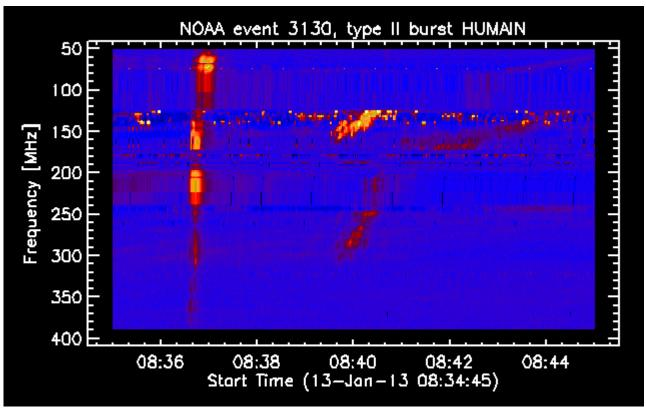
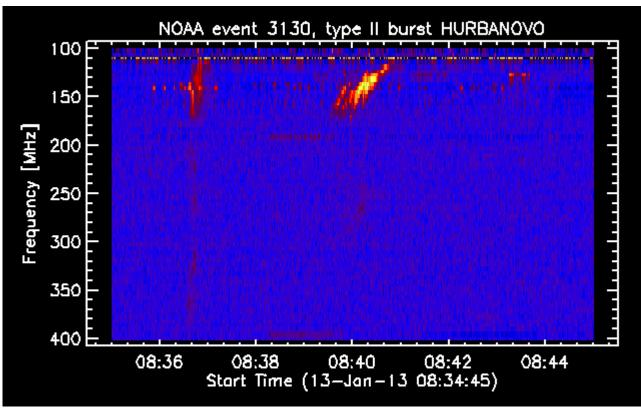


Figure 5: HUMAIN, Royal Observatory of Belgium. LPDA pointing to the sun. Frequency resolution: 1.7 MHz

Page: 5/15



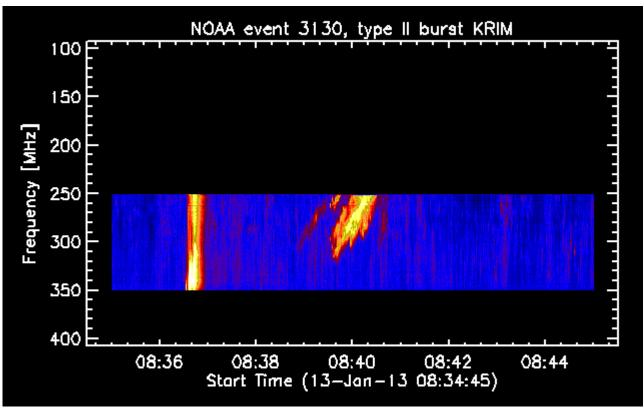


Page: 6/15

Figure 6: HURBANOVO, Slovakia. LPDA pointing to meridian transit.

Frequency resolution: 4.1 MHz



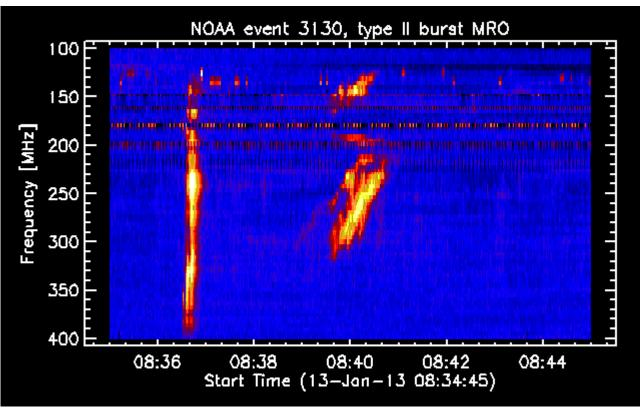


Page: 7/15

Figure 7: KRIM, Ukraine. 16-element array pointing to the sun.

Frequency resolution: 0.49 MHz



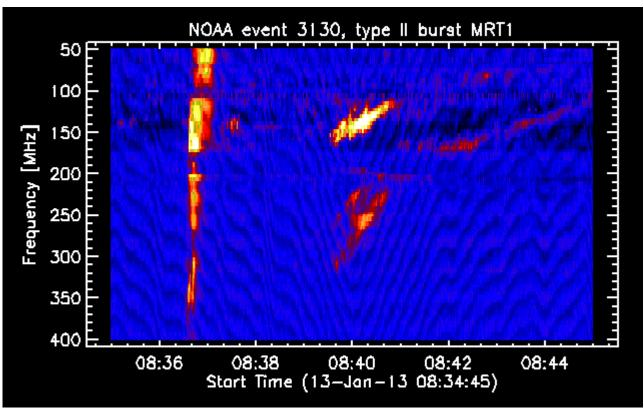


Page: 8/15

Figure 8: MRO, Finland. LPDA pointing to the sun

Frequency resolution: 3.9 MHz

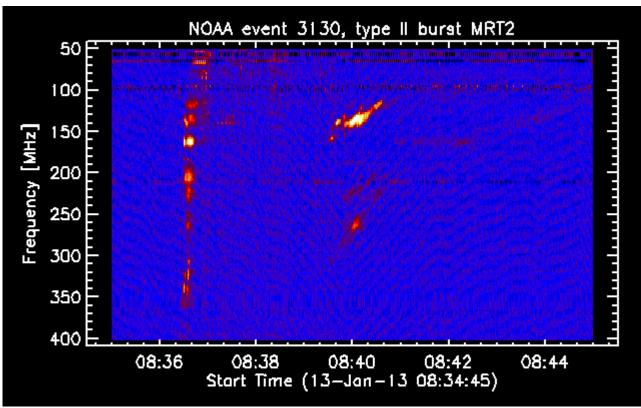




Page: 9/15

Figure 9: MRT1, Mauritius. LPDA linear 1 pointing to zenith. Frequency resolution: 4.1 MHz



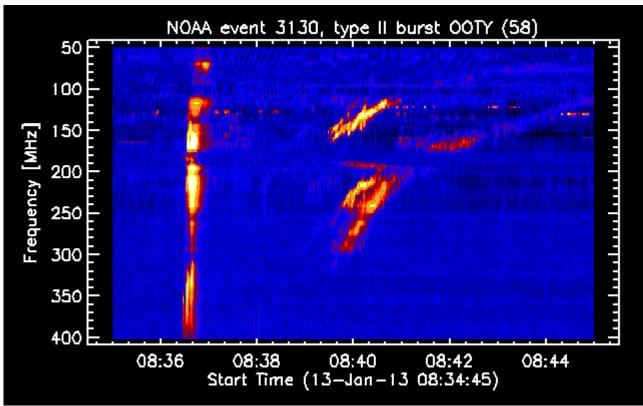


Page: 10/15

Figure 10: MRT2, Mauritius. LPDA linear 2 pointing to zenith

Frequency resolution: 2.0 MHz



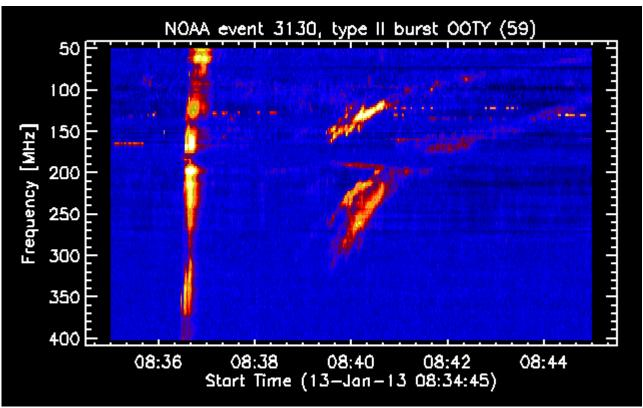


Page: 11/15

Figure 11: OOTY, India. LPDA 1 pointing to zenith

Frequency resolution: 1.9 MHz





Page: 12/15

Figure 12: OOTY, India. LPDA linear 2 pointing to zenith.

Frequency resolution: 1.9 MHz



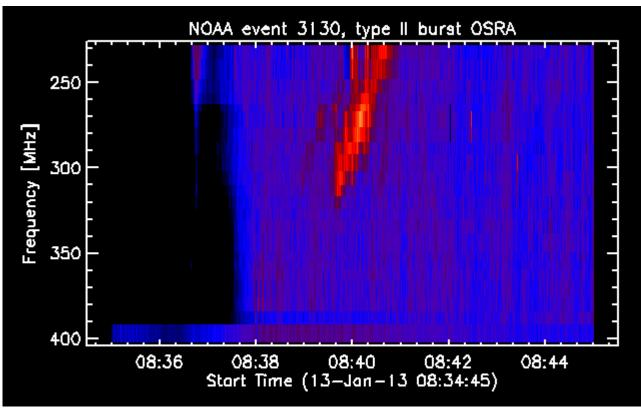
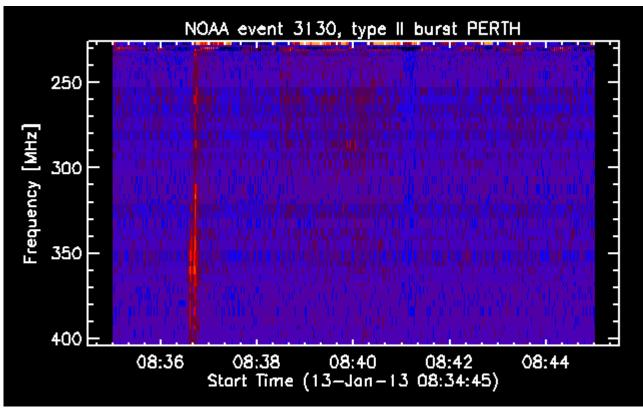


Figure 13: OSRA, Ondrejov, Czech Republic. 7m dish pointing to the sun Frequency resolution: 7.1 MHz

Page: 13/15





Page: 14/15

Figure 14: PERTH, Australia. LPDA pointing to the sun Frequency resolution: 4.3 MHz





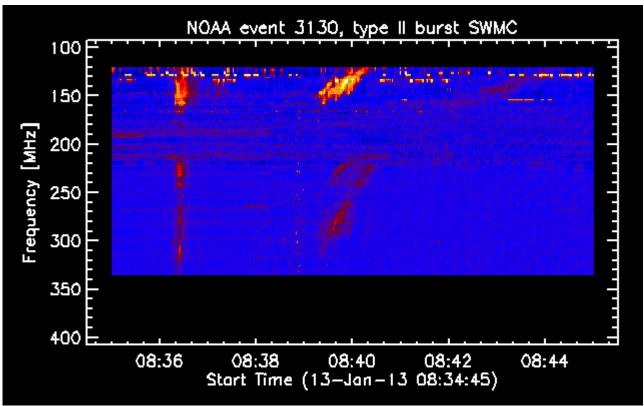


Figure 15: SWMC, Space Weather Monitoring Center, Helwan, Egypt, LPDA pointing to zenith. Frequency resolution: 1.1 MHz

To remember:

CALLISTO or Callisto denotes to the spectrometer itself while e-Callisto denotes to the worldwide network.

Page: 15/15